Mentoring Mondays, 13 Sep 2021 Conflicting Title Elements: Rules of Construction

# Jerry Mahun, PLS jerrymahun.com Home | Mentoring Mondays | Rules of Construction password: monday\_roc



Typos in original Powerpoint. Corrected version uploaded Mon 13 Sep 10:00 am CDT



#### The original Spice Girls?

#### Man beaten to death with spice grinders

DHAKA, Bangladesh (AP) — Five women armed with heavy spice grinders and iron rods surprised a sleeping man and beat him to death over a land dispute, a newspaper said Thursday.

The women, aged 18 to 45, attacked the man in his hut near Dhaka late Wednesday and he died a few hours later, the newspaper Ittefaq said.

Their family had been engaged in a long-standing dispute with the man over about a half-acre of land, Ittefaq said.

# Learning Objectives

How parcels and boundaries are created Where the Rules of Construction come from What are unwritten rights How gaps and overlaps are handled The Statute of Frauds and why it matters Description interpretation issues: Ambiguities; Controlling/informative terms Written intent conflicts

# Just enough to be dangerous...

A ~40 slide Powerpoint doesn't make you a description interpretation expert. This material is a general overview with a lot of caveats because it is based on common law.

Common law can vary between jurisdictions; must be familiar with your area. Often there is no definitive solution to a re-establishment problem, only the "best" given the circumstances.

Changing evidence even a little can dramatically affect the conclusion. Research is key, including a title search back to parcel beginnings and parol evidence.

Consider all reasonable alternatives and why they do or don't apply.

A. What, Why?

Parent-Child

At least one new boundary

Possible shared boundaries



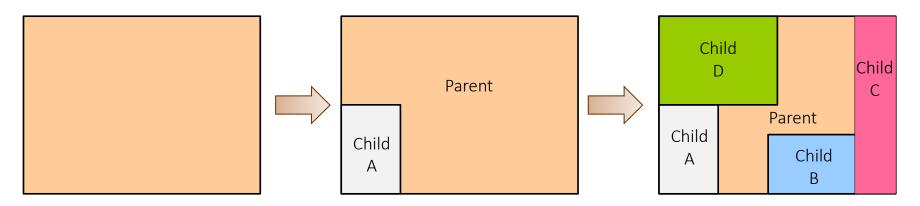


Multiple children, multiple new boundaries – how do they relate?

Family analogy

Child inherits characteristics from parent

Parent must provide for child



#### B. Processes

How boundaries are created affect:

Description type

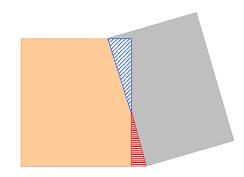
How are gaps and overlaps handled

Boundary creation

- Establishes boundary once and forever.
- Creates adjoiner relationship
- Location is "without error."
- Creates evidence framework for later re-establishment.

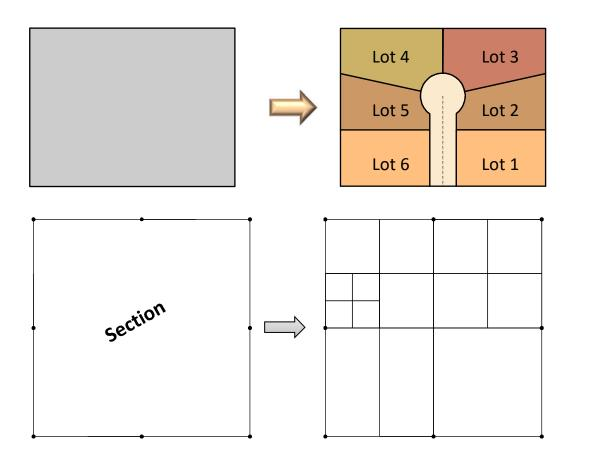
Creation methods Simultaneous

- Sequential
- Combination



- B. Processes
  - 1. Simultaneous

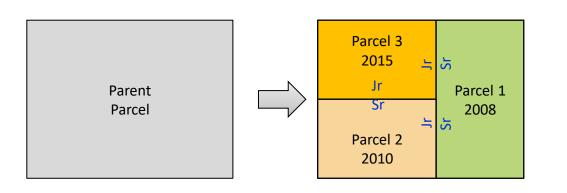
Boundaries created at the same time by the same legal instrument. Have equal standing - no Sr-Jr relationships.



Description types Lot and block Aliquot part

- B. Processes
  - 2. Sequential

New parcels created independently from same parent over time. Earlier created boundaries have precedence (senior) over later created ones (junior).



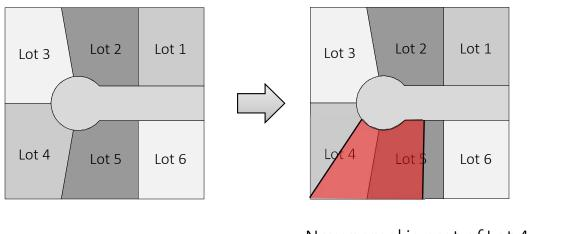
Description types Metes Bounds Metes and Bounds

- B. Processes
  - 3. Combination

New parcels created by combination of simultaneous and sequential processes.

New boundaries can have characteristics of either or both.

Senior-junior standing may or may not exist



Description type Quasi-metes and bounds; "of"

New parcel is part of Lot 4 and part of Lot 5

Evaluation framework (aka Order of Importance of Conflicting Elements)

Right of possession (unwritten rights)		Particular
Senior right (in case of overlap)		circumstances
Written intentions of the parties (description)		Written
Call for survey		Record
Call for monuments; adjoiner		
Direction/distance		
Area/Coordinates	ļ	

V

If elements conflict, RoC indicates their relative weight

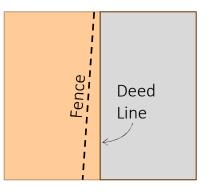
Not strict; guidelines

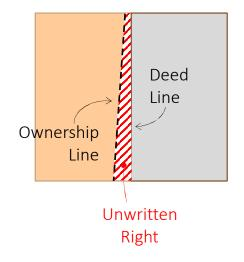
Increasing weight

Description wording can change order

If higher elements are lost, lesser elements carry greater weight.

A. Right of Possession: Unwritten Rights Based on adjacent owners actions/inactions Ownership departs from description Doctrines Adverse possession Prescription Oral agreement Equitable estoppel Recognition and acquiescence Ownership determined by courts Surveyor doesn't have authority Map deed and use (encroachment) lines





B. Senior Right: Gap or Overlap

Precedence establishment

Once boundary is created, Sr-Jr relationship is established and doesn't change unless boundary is legally removed.

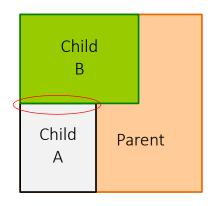
Is a **boundary** attribute, not an **owner** attribute

Child inherits parent's Sr-Jr standing along shared boundaries.

Parent is junior to children – parent must provide.

≥2 adjoining children from common parentoverlap/gap potential

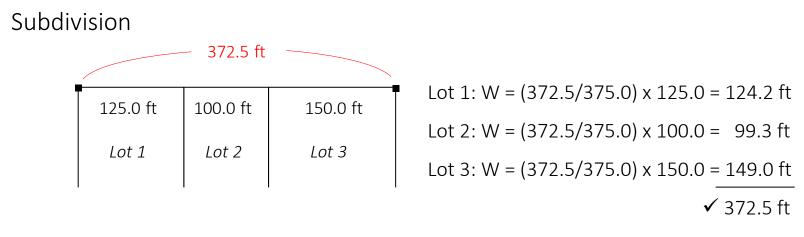
Resolution depends on how parcels are created



- B. Senior Right: Gap or Overlap
  - 1. Simultaneous

Parcel boundaries have equal standing: no sr-jr rights

Excess or deficiency proportioned between found original corners

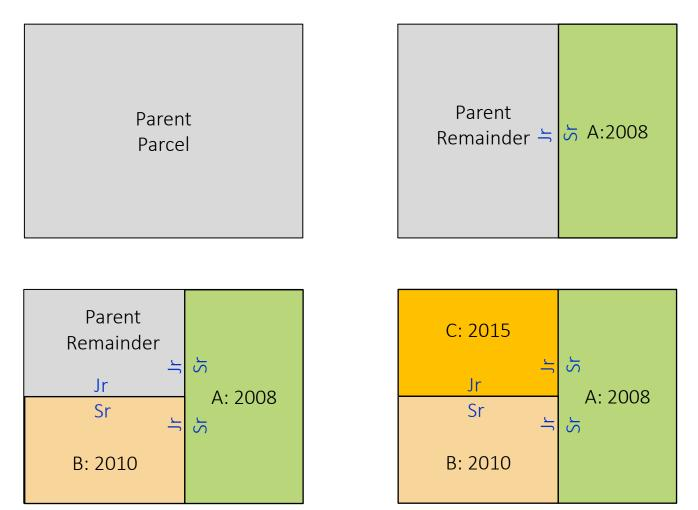


#### USPLS

Single or Double Proportionate Measurement

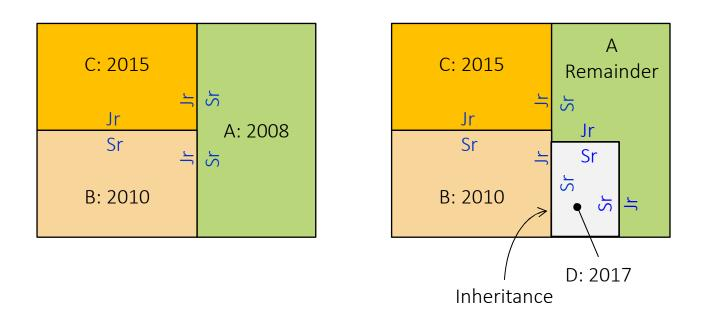
- B. Senior Right: Gap or Overlap
  - 2. Sequential

Earlier created boundaries have higher standing than later boundaries



- B. Senior Right: Gap or Overlap
  - 2. Sequential

Child inherits parent's sr-jr relationship along shared boundaries



Parcel D description might call Parcel B as adjoiner **but** Parcel D is senior by inheritance.

- B. Senior Right: Gap or Overlap
  - 2. Sequential

Along sr-jr boundaries:

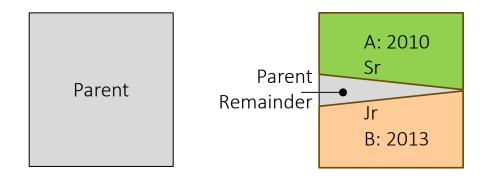
- Sr parcel protected in case of an overlap the junior parcel yields.
- If excess, gap is parent remainder.

Touchy situation: Give to one parcel or other or split between?

Obviously original intent wasn't for a gap to exist.

"The question is not what reasonable men intended to convey but what they in fact described in the contract or memorandum."

Wiegand v. Gissal, 28 Wis. 2d 488, Wis. Supreme Court 1965 The gap was not conveyed.



- B. Senior Right: Gap or Overlap
  - 3. Combination

Parcel boundaries may or may not have sr-jr relationships

Example:

Subdivision: simultaneous, no sr-jr relationships

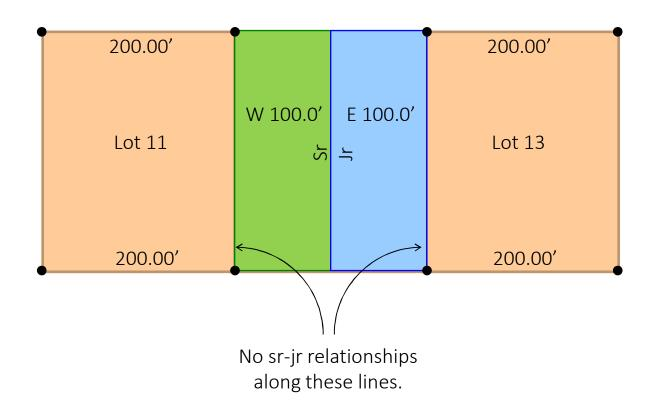
200.00'	200.00'	200.00′
Lot 11	Lot 12	Lot 13
20111	20112	201 10
200.00'	200.00'	200.00'
200.00	200.00	200.00

- B. Senior Right: Gap or Overlap
  - 3. Combination

Parcel boundaries may or may not have sr-jr relationships

Example:

Sequentially: "West 100.0 ft of Lot 12" later "East 100.0 ft of Lot 12"

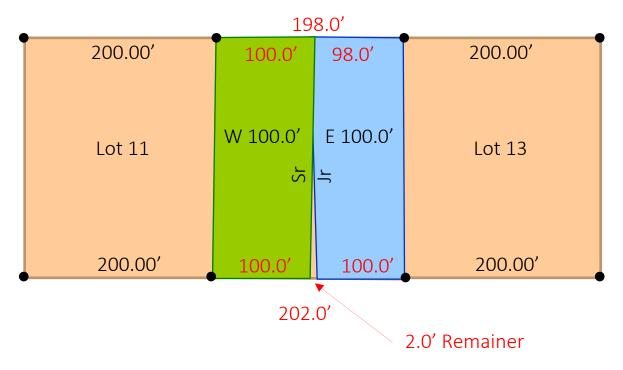


- B. Senior Right: Gap or Overlap
  - 3. Combination

Parcel boundaries may or may not have sr-jr relationships

Example:

Sequentially: "West 100.0 ft of Lot 12" later "East 100.0 ft of Lot 12" Resurvey: Deficiency on N, excess on S creates 2.0 ft remainder

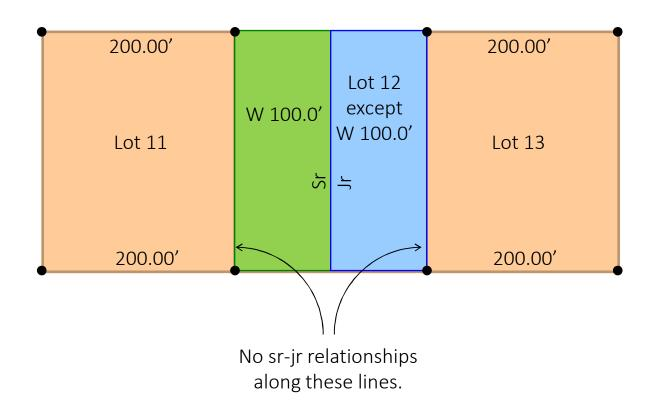


- B. Senior Right: Gap or Overlap
  - 3. Combination

Parcel boundaries may or may not have sr-jr relationships

Example:

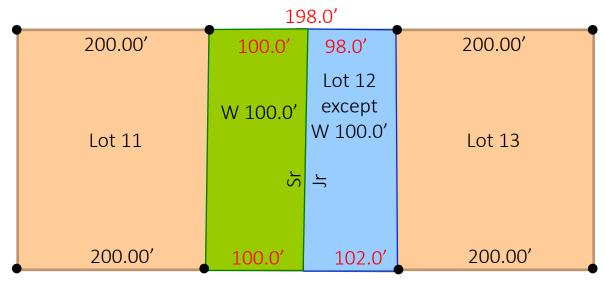
Instead: "West 100.0 ft of Lot 12" later "Lot 12 except West 100.0 ft"



- B. Senior Right: Gap or Overlap
  - 3. Combination

Parcel boundaries may or may not have sr-jr relationships Example:

Instead: "West 100.0 ft of Lot 12" later "East 100.0 ft of Lot 12" Resurvey: Deficiency on N, excess on S to junior parcel



<sup>202.0&#</sup>x27;

- C. Written Intent
  - 1. Background
    - a. Statute of Frauds (SoF)

Contract must be in writing to be valid.

- All terms included
- Prevents contradiction by action or word
- Interested third parties can interpret



Deed is a contract for property conveyance

- Description defines physical extent and rights transferred
- Written intent

What about unwritten rights?



Courts do not view unwritten rights as title *transfer* but instead as title *clarification*.



#### C. Written Intent

- 1. Background
  - b. Description Interpretation
  - Simultaneous: references to map or plat
    - Unless errors on map, intent relatively clear

Sequential or Combination: narrative descriptions

Greater conflicts potential

• Archaic terms, "ancient" measurements

"Commencing at a point 20 rods 19 links North of a point that is 26 links East of the East side of the steel tube at the Northeast corner of the wagon bridge..." (1992)



Written by non-surveyors

"Commencing at the West 1/4 corner of Section 9; thence N80° 29ft 17in. East, 2781.62 ft; thence S89° 11ft East, 177.84 ft;..." (1996)

Surveyor must follow common law principles to interpret & apply description

#### C. Written Intent

- 1. Background
  - c. Controlling and Informative Terms

Controlling: defines course termination and/or path Key words: to, along, parallel, perpendicular, with, continuing... Identify a condition

Informative: all other terms, help identify controlling term(s)



"..thence North 38 degrees West 139.6 feet **to** an iron stake..." Go to and end at the iron stake (*to*); Monument higher element, dist & dir yield if conflict.

"...thence southwesterly **along** said high water mark **to** an iron stake..." Course follows topographic feature (*along*) and ends at an iron stake (*to*);

#### C. Written Intent

- 1. Background
  - d. Ambiguities

(1) Extrinsic evidencePhysical and parol evidence outside the description.Cannot be used to change description terms, only help explain.



(2) Ambiguity Types

Ambiguity: when something can be *reasonably* interpreted more than one way. Introduces confusion.

Common in descriptions written by non-surveyors.

- C. Written Intent
  - 1. Background
    - d. Ambiguities
      - (2) Ambiguity Types
      - (a) Latent

Hidden, not apparent until application.

"Commencing at a point 84 1/4" East of the center of Section Seven (7); being station "A" having bearing tree viz; a black oak 14 inches in diameter, South 6" East 57 links distant, (said black oak being North 84 3/4" East, 24 7/25 rods of Stephen A. Thayer dwelling house),..." (1999)



May need extrinsic evidence to reconstruct location

#### C. Written Intent

- 1. Background
  - d. Ambiguities
    - (2) Ambiguity Types
    - (a) Patent
      - Obvious, immediately apparent
        - "... thence S55° 55ft 20in West, 15.36 ft;"" (1999)



Mistake in original contract.

Mistake must be found and applied where it occurred.

Correction instrument

#### C. Written Intent

2. Call for survey

Some boundary creations are based on survey and monumentation USPLS: survey before sale Subdivision plat: map and monument before sale

Survey & map are primary evidence of intent. Typical for simultaneously created parcels.

#### 3. Monuments and Corners

a. Monument v Corner

Corner: legal location; dimensionless

Monument: physical feature used to mark a corner

Monument is corner surrogate, if it controls



- C. Written Intent
  - 3. Monuments and Corners
    - b. Monument
      - (1) To control over lesser elements Must be
        - Called in description
        - Identifiable
        - Undisturbed
        - Can control
        - Direction and termination
        - Direction only; termination controlled by higher element
        - (2) Accessories

When established at original monument placement, are considered part of the monument.



- C. Written Intent
  - 3. Monuments
    - b. Monument
      - (3) Disposition: Location certainty
      - Existent (Found): position can be identified by original mon/acc or acceptable physical & parol evidence. Location is certain.
      - Obliterated: no traces of original mon/acc, but position can be re-est beyond reasonable doubt using physical & parol evidence.
      - Lost: Insufficient evidence to re-est beyond reasonable doubt. Must resort to measurements to surrounding corners.



#### C. Written Intent

- 3. Monuments
  - b. Monument
    - (4) Corner by Common Report
    - Location based on reputation
    - Reasonable location
    - Accepted by all affected parties
    - Location can't be disproved

Avoid using this location justification. Based on unwritten rights. Evidence collection and evaluation.

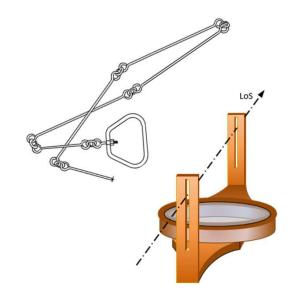


- C. Written Intent
  - 4. Measurements
    - a. Distance and Direction

Inferior to a controlling monument Control if:

- Monuments not called
- Called monuments are lost

Direction basis? Can recreate in field?



How numbers are written convey magnitude and implied accuracy.

"North, 200 ft"

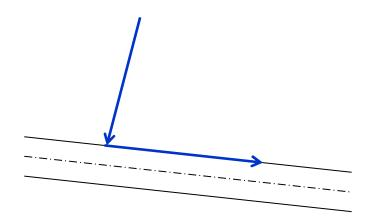
How close to north? Distance to 100 ft, 10 ft, 1 ft?

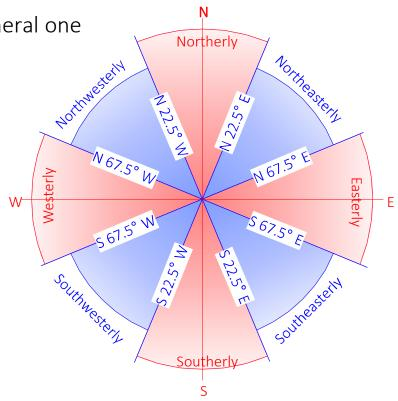
"...thence S88°16′52"W, 0.30 feet to the existing east line of Section 1, T5N, R9E; thence S00°18′01"W, 0.01 feet along said east line of Section 1;..." (2002)

- C. Written Intent
  - 4. Measurements
    - b. General directions
      - Informative term

A range of directions for each general one

"...to the northerly sideline of Maple Drive; thence easterly along said sideline..."





- C. Written Intent
  - 4. Measurements
    - c. What's a conflict?

Last two courses "... thence S18°20'W, 283.2 ft to a 1/2-inch iron pin; thence 220 ft back to the point of beginning."

All corners have been recovered until last one before POB.

AX

No mon evidence at S18°20'W, 283.2 ft, pt A.

1/2-inch iron pin at S17°50'10"W, 285.72 ft, p B.

A & B ~3 ft apart.

POB to pt A is 220.5 ft, to pt B 224.52 ft.

Are dist and dir to pt B "too far" from record dir and dist?
Can lower elements control over higher elements?
Does pt A fit closing line better than pt B?
Is B-POB dist within the uncertainty of the 220 ft call?
How much must elements differ to conflict with each other?

Extrinsic evidence?

- C. Written Intent
  - 5. Area/Coordinates
    - a. Area

USPLS: nominal or legal area. Actual area may be larger or smaller.

Subdiv laws: areas included on plat

Informative in both cases.

M&B descriptions Area generally in summation


"...said parcel containing 1.5 acres."

Informative

Controls if intent was to convey specific amount.

"...the Easterly 2 acres..."

"...the southeasterly half ... "



#### C. Written Intent

#### 5. Area/Coordinates

#### b. Coordinates

Coordinates, even with GPS, are derived quantities.

Historically have either not been included or were informative.

Times changing':

"...thence Northerly 487 feet, more or less, to GPS waypoint, Lat. 43.828655, Long. -90.661033; thence Northwesterly 296 feet, more or less, to GPS waypoint, Lat. 43.829424, Long. -90.661390; thence Westerly 298 feet more or less, to GPS waypoint, Lat. 43.829516, Long. -90.662515;..." (2005)

No higher element calls.


Controlling terms: to GPS waypoint

Coordinate questions

Units? Accuracy? Datum/adjustment?

- C. Written Intent
  - 6. More or less
    - Indicates an element has unknown certainty.
    - The element is informative
    - Similar terms: *approximately, plus minus, ±, about* 
      - "...thence running in an Easterly and Southeasterly direction along the South and Southwesterly line of private road that is used by the grantee herein a distance of about 28 rods; thence..." (2001)

Need extrinsic evidence

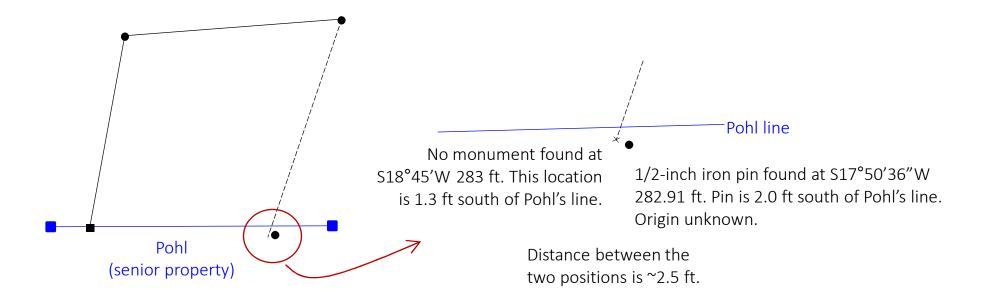


- C. Written Intent
  - 7. Conflicting Title Elements
    - "...Beginning at a 1-inch diameter iron bar in the north line of the Pohl property; thence N10°20'E 241 ft to a 1/2-inch iron pin; thence N85°35'E 267 ft to a 1/2-inch iron pin; thence S18°45'W 283 ft; thence back to the point of beginning"

First two courses found with no issues. Diagram shows third course situation.

How to run in last two courses?

Assume no extrinsic evidence available.



#### C. Written Intent

#### Short answer

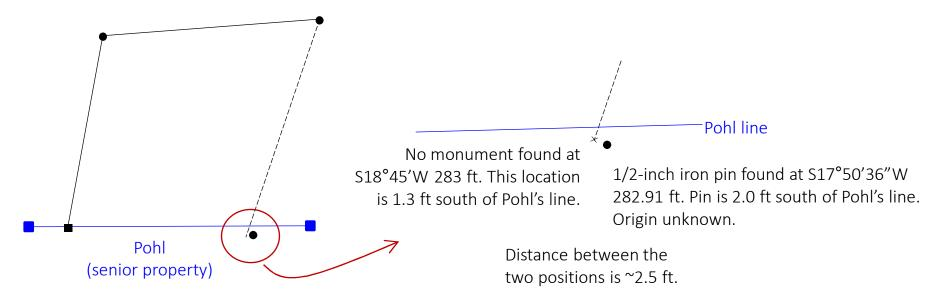
Proceed at record S18°45′W, ~281.7 ft, to Pohl's line and stop. Monument not called for, so it can't control. Neither can the 283 ft distance since that would violate Pohl's senior right.

#### Longer answer

Although we are looking for the termination of the third course, we can check the next course to see if it provides any additional informative terms, such as a distance back to the POB. In this case it doesn't but if it did that *might* help.

Regardless, we know the third course must stop at Pohl's senior line.

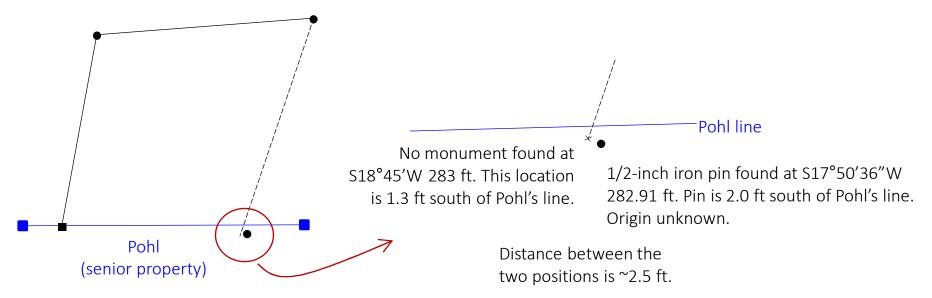
Does the monument have a controlling role? Why is it there? Accept because it's like the others? Accept by Common Report?



#### C. Written Intent

#### Longer answer continued

- Are S17°50'36"W & 292.91 ft w/in uncertainty of record S18°45'W and 283 ft? Brng might not, but the dist is. Does that mean because distance fits that the bearing yields and the monument controls direction?
- Without a monument call, that's a tough sell.
- Monument might be a potential unwritten rights ownership corner and line, but that's not for the surveyor to decide.
- May be a reason the monument exists, but nothing in the description gives it authority.
- What sources of extrinsic evidence should be investigated?
- Always identify plausible alternatives and explain why they aren't acceptable.



# Learning Objectives

How parcels and boundaries are created Where the Rules of Construction come from What are unwritten rights How gaps and overlaps are handled The Statute of Frauds and why it matters Description interpretation issues: Ambiguities; Controlling/informative terms Written intent conflicts

# **Questions?**

